

UNIVERSITY OF CALIFORNIA COOPERATIVE EXTENSION KINGS COUNTY

Corn & Forage Production Meeting



February 21-22

680 N. Campus Drive, Suite A (559) 582-3211, ext. 2730

website: http://cekings.ucdavis.edu Hanford, CA 93230

email: ccollar@ucdavis.edu Fax (559) 582-5166

Corn and Forage Production Meeting

Introduction and Welcome

Corn Leafhopper and Corn Stunt in the San Joaquin Valley

Charlie Summers, Entomologist, Kearney Ag Center, Parlier, CA and Albert Newton, Staff Research Associate—Entomology, Kearney Ag Center, Parlier, CA

Timing of Harvest for Wheat, Grain or Forage

Steve Wright, Farm Advisor, UCCE Tulare and Kings Counties

What You Need to Know About Dairy Manure Nitrogen

David Crohn, Associate Professor of Environmental Science, Extension Biological Systems Engineer

How Triple Cropping Fits Into Dairy Nutrient Management Plans

Carol Frate, Farm Advisor, UCCE Tulare County and Shannon Mueller, Farm Advisor, UCCE Fresno County

Break

Using Conservation Tillage to Make Triple Cropping Reliable

Jeff Mitchell, Ph. D., Cropping Systems Specialist, Kearney Ag Center, Parlier, CA

Weed Management Issues in CT Dairy Forage Systems

Anil Shrestha, Ph.D., IPM Weed Ecologist, Kearney Ag Center, Parlier, CA

Choosing and Installing Flow Meters for Nutrient Management

Marsha Campbell Mathews, Farm Advisor, UCCE Stanislaus County

For your convenience, this meeting will be held at each of the following locations:

Feb 21 morning 8:30 - 12 Hanford

Feb 21 afternoon 1:30 - 5:00 Tulare

Feb 22 morning 8:30 – 12 Modesto

Feb 22 afternoon 1:30 – 5:00 Riverdale

See below for locations and map

For more information, call Marsha or Marie at (209) 525-6800

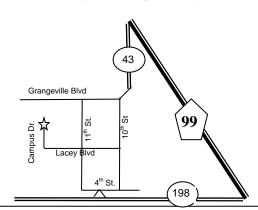
February 21, 2008, 8:30 – 12:00 noon

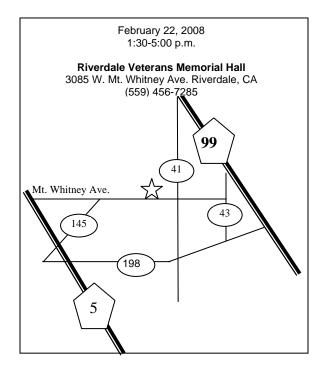
UCCE Hanford, CA

630 Campus Drive, Suite F (559) 582-3211 x 2730

Hwy 43 (south), turn right onto N 10th Ave. Turn right on Grangeville Blvd., left onto 11th Turn left onto W Lacey Blvd. Turn right on Campus Dr.

From Hwy 198 (west), exit Redington St Turn slight left on W 4th St. turn right on S 11th Turn left on Lacey Blvd. Turn right on Campus Dr.





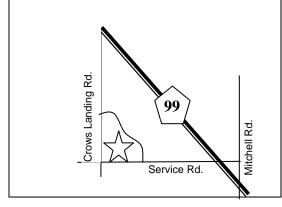
February 22, 2008 8:30 – 12:00 noon

UCCE Stanislaus County

3800 Cornucopia Way, Modesto, CA (209) 525-6800

From Hwy 99 (south), exit Crows Landing Road Turn left onto Cornucopia Way (Ag Center)

From Hwy 99 (north), take the Mitchell Rd. exit Turn left onto Service Rd. turn right onto Cornucopia Wav.



February 21, 2008 1:30-5:00 p.m.

Tulare County Ag Building

4437 S. Laspina St., Tulare, CA (559) 685-3303

From Hwy 99 take the Paige exit (east) Turn right (south) onto Laspina, 1 mile

